COMPREHENSIVE CITY PLANNING CALENDAR

of

The City of New York

CITY PLANNING COMMISSION

WEDNESDAY, APRIL 10, 2019

MEETING AT 10:00 A.M.

NYC CITY PLANNING COMMISSION

HEARING ROOM, LOWER CONCOURSE

120 BROADWAY

NEW YORK, NEW YORK



Bill de Blasio, Mayor City of New York

[No. 7]

Prepared by Yvette V. Gruel, Calendar Officer

To view the Planning Commission Calendar and/or the Zoning Resolution on the Internet, visit the Department of City Planning (DCP) home page at:

nyc.gov/planning

A

CITY PLANNING COMMISSION

GENERAL RULES OF PROCEDURE AS PERTAINING TO PUBLIC MEETINGS

- 1. A quorum shall consist of seven members.
- 2. Final action by the Commission shall be by the affirmative vote of not less than seven members.
- 3. Except by unanimous consent, matters upon which public hearings are required by law shall lie over until the next meeting following the public hearing.
- 4. Matters not on the calendar may be considered by unanimous consent.

NOTE - Matters scheduled for public hearing by the City Planning Commission usually appear in three calendars: in Section I, (Scheduling Dates for Future Public Hearings), in Section II, (Reports), and in Section III, (Public Hearings).

NOTICE--CALENDARS: City Planning Commission calendars and disposition sheets are now available on the Department of City Planning's web site (www.nyc.gov/planning).

If you wish to be notified of the web site availability of calendars and disposition sheets, please send your name, organization and E-mail address to the address listed below.

City Planning Commission

Calendar Information Office 120 Broadway – 31st Floor New York, New York 10271

For Additional Calendar Information: call (212) 720-3370.

В

CITY PLANNING COMMISSION

120 Broadway, 31st Floor, New York, N.Y. 10271

MARISA LAGO, Chair

KENNETH J. KNUCKLES, Esq., Vice Chairman

ALLEN P. CAPPELLI, Esq.

ALFRED C. CERULLO, III

MICHELLE R. DE LA UZ

JOSEPH I. DOUEK

RICHARD W. EADDY

HOPE KNIGHT

ANNA HAYES LEVIN

ORLANDO MARIN

LARISA ORTIZ

RAJ RAMPERSHAD, Commissioners

YVETTE V. GRUEL, Calendar Officer

The regular public meetings of the Commission shall be held twice monthly on Wednesday at 10:00 a.m. in the NYC City Planning Commission Hearing Room, Lower Concourse, 120 Broadway, Manhattan, unless otherwise ordered.

TABLE OF CONTENTS

WEDNESDAY APRIL 10, 2019

Roll Call; Approval of Minutes	1
I. Matters to Be Scheduled for Public Hearing on April 24, 2019	1
II. Reports	3
III. Public Hearing	14
IV. Schedule of Meetings: January 1, 2019 – December 31, 2019	18
Community Board Public Hearing Notices are available in the Calendar Informat Floor, 120 Broadway, New York, N.Y. 10271	ion Office, 31st

The next regular public meeting of the City Planning Commission is scheduled for April 24, 2019.

 \mathbf{C}

GENERAL INFORMATION

HOW TO PARTICIPATE:

Signing up to speak: Anyone wishing to speak on the items listed under "Public Hearings" in this Calendar is requested to fill out a speaker's slip available at the staff desk outside the hearing chambers on the day of the hearing. Public officials will be given speaking priority. The first five speakers in favor will be heard and given the opportunity to conclude their testimony before the next five speakers in opposition are heard. The hearing will proceed in this manner until all speakers present have had an opportunity to be heard.

Length of Testimony: To give others an opportunity to speak, all speakers are asked to limit their remarks to three minutes.

Electronic Comments: Anyone wishing to present facts or to inform the Commission of their view on an item in this calendar, but who cannot or does not wish to speak at the public hearing, may submit comments electronically using the CPC Comments Form on the public meeting page of the Department of City Planning website:

http://www1.nyc.gov/site/planning/about/commission-meetings.page

Written Comments: Anyone wishing to present written facts or to inform the Commission of their view on an item in this calendar, but who cannot or does not wish to speak at the public hearing, may also fill out the form below and return it to the desk outside the hearing chambers, or mail their written comments to:

CITY PLANNING COMMISSION Calendar Information Office – 31st Floor 120 Broadway, New York, N.Y. 10271

Subject				
Date of Hearing _		Calendar No		
Borough	ULURP No	o.:	CD No.:	
Position: Oppo	osed			
In Fa	vor			
Comments:				
Name:				
Organization (if an	v)			

APRIL 10, 2019

APPROVAL OF THE MINUTES OF the Public Meeting of March 27, 2019 and Special Meeting of April 8, 2019

I. PUBLIC HEARINGS OF THE FOLLOWING MATTERS TO BE SCHEDULED FOR WEDNESDAY, APRIL 24, 2019
STARTING AT 10:00 A. M. NYC CITY PLANNING COMMISSION HEARING ROOM, LOWER CONCOURSE,
120 BROADWAY
NEW YORK, NEW YORK

BOROUGH OF MANHATTAN

No. 1

515 WEST 18TH STREET GARAGE

CD 4 C 190213 ZSM

IN THE MATTER OF an application submitted by 18th Highline Associates, L.L.C. pursuant to Sections 197-c and 201 of the New York City Charter for the grant of special permits pursuant to Section 13-45 (Special Permits for additional parking spaces) and Section 13-451 (Additional parking spaces for residential growth) of the Zoning Resolution to allow an attended accessory parking garage with a maximum capacity of 180 spaces on portions of the ground floor and cellar of a proposed mixed-use building on property located at 515 West 18th Street (Block 690, Lots 12, 20, 29, 40, 54 and 1001-1026), in C6-2 and C6-3 Districts, within the Special West Chelsea District.

Plans for this proposal are on file with the City Planning Commission and may be seen at 120 Broadway, 31st Floor, New York, N.Y. 10271-0001.

Resolution for adoption scheduling April 24, 2019 for a public hearing.

BOROUGH OF QUEENS

No. 2

76TH DRIVE AND AUSTIN STREET REZONING

CD 6 C 180399 ZMQ

IN THE MATTER OF an application submitted by Able Orthopedic & Sports Medicine, PC pursuant to Sections 197-c and 201 of the New York City Charter for an amendment of the Zoning Map, Section No. 14b, changing from an R2 District to an R3-2 District property bounded by 76th Drive, a line perpendicular to the southeasterly street line of 76th Drive distant 55 feet northeasterly (as measured along the street line) from the point of intersection of the southeasterly street line of 76th Drive and northeasterly street line of Austin Street, 77th Avenue, and Austin Street;

as shown on a diagram (for illustrative purposes only) dated February 11, 2019, and subject to the conditions of CEQR Declaration E-522.

Resolution for adoption scheduling April 24, 2019 for a public hearing.

II. REPORTS

BOROUGH OF THE BRONX

No. 3

5011 WALDO AVENUE

CD 8 N 190271 ZAX

IN THE MATTER OF an application submitted by Raphael Inzlicht pursuant to Sections 105-421 of the Zoning Resolution, for the grant of an authorization for modification of topographic features on a Tier I site to facilitate an enlargement to an existing single-family residence, on a site located at 5011 Waldo Avenue (Block 5828, Lot 3597) within the Special Natural Area District (NA-2).

For consideration.

No. 4

WAVE HILL GARDENS

CD 8 N 190245 ZAX

IN THE MATTER OF an application submitted by the NYC Department of Design and Construction pursuant to Section 105-91 of the Zoning Resolution, for the grant of an authorization for a special district designation on public parks in order to modify the existing parking lot, build a new pedestrian path, erect a new visitors kiosk, and build a new pedestrian gate at the Wave Hill Gardens located at 675 West 252nd Street (Block 5937, Lot 440) within the Special Natural Area District (NA-2).

No. 5

4637 GROSVENOR AVENUE

CD 8 N 190239 ZAX

IN THE MATTER OF an application submitted by Claud Pappas pursuant to Sections 105-432 of the Zoning Resolution, for the grant of an authorization for a modification of yard, height and setback regulations, and parking location regulations to facilitate an approximately 450 square foot vertical enlargement to an existing single family residence, on a site located at 4637 Grosvenor Avenue (Block 5822, Lot 2750) within the Special Natural Area District (NA-2).

For consideration.

BOROUGH OF BROOKLYN

Nos. 6 & 7

CD 3 SANITATION GARAGE

No. 6

CD 1 C 190211 PQK

IN THE MATTER OF an application submitted by the Department of Sanitation and the Department of Citywide Administrative Services, pursuant to Section 197-c of the New York City Charter, for the acquisition of property located at 525 Johnson Avenue (Block 2987, Lot 16) for continued use as a sanitation garage.

(On February 27, 2019, Cal. No. 2, the Commission scheduled March 13, 2019 for a public hearing. On March 13, 2019, Cal. No. 33, the hearing was closed.)

No. 7

CD 1 C 190212 PQK

IN THE MATTER OF an application submitted by the Department of Sanitation and the Department of Citywide Administrative Services, pursuant to Section 197-c of the New York City Charter, for the acquisition of property located at 145 Randolph Street (Block 2976, Lot 45) for continued use as a parking lot.

(On February 27, 2019, Cal. No. 3, the Commission scheduled March 13, 2019 for a public hearing. On March 13, 2019, Cal. No. 34, the hearing was closed.)

For consideration.

No. 8

BROWNSVILLE NORTH NCP

CD 16 C 190177 HAK

IN THE MATTER OF an application submitted by NYC Department of Housing Preservation and Development (HPD)

- 1) pursuant to Article 16 of the General Municipal Law of New York State for:
 - a) the designation of property located at 379 -383 Howard Avenue (Block 1446, Lots 1 and 3) and 1297 East New York Avenue (Block 1476, Lot 34) as an Urban Development Action Area; and
 - b) Urban Development Action Area Project for such area; and
- 2) pursuant to Section 197-c of the New York City Charter for the disposition of such properties to a developer to be selected by HPD;

to facilitate the construction of two buildings containing a total of approximately 32 units of affordable housing.

(On February 27, 2019, Cal. No. 4, the Commission scheduled March 13, 2019 for a public hearing. On March 13, 2019, Cal. No. 35, the hearing was closed.)

For consideration.

BOROUGH OF MANHATTAN

No. 9

HAVEN GREEN

CD 2 C 190184 HAM

IN THE MATTER OF an application submitted by the NYC Department of Housing Preservation and Development (HPD)

- 1) pursuant to Article 16 of the General Municipal Law of New York State for:
 - a) the designation of property located at 199-207 Elizabeth Street a.k.a 222-230 Mott Street (Block 493, Lot 30) as an Urban Development Action Area; and
 - b) an Urban Development Action Area Project for such area; and
- 2) pursuant to Section 197-c of the New York City Charter for the disposition of such property to a developer to be selected by HPD;

to facilitate development of a building containing approximately 123 affordable housing units, community facility and open space.

(On February 27, 2019, Cal. No. 5, the Commission scheduled March 13, 2019 for a public hearing. On March 13, 2019, Cal. No. 36, the hearing was closed.)

No. 10

66 HUDSON YARDS STREETSCAPE TEXT AMENDMENT

CD 4 N 190205 ZRM

IN THE MATTER OF an application submitted by 509 W 34, LLC, pursuant to Section 201 of the New York City Charter, for an amendment of the Zoning Resolution of the City of New York, amending Article IX, Chapter 3 (Special Hudson Yards District) for the purpose of modifying lobby and street tree provisions in Four Corners Subarea A2.

Matter <u>underlined</u> is new, to be added; Matter struck out is to be deleted; Matter within # # is defined in Section 12-10;

* * * indicates where unchanged text appears in the Zoning Resolution.

ARTICLE IX - SPECIAL PURPOSE DISTRICTS

Chapter 3
Special Hudson Yards District

93-10 USE REGULATIONS

* * *

93-14 Ground Floor Level Requirements

The following provisions relating to retail continuity and transparency requirements shall apply to all subdistricts in the #Special Hudson Yards District#, except that the provisions of this Section shall not apply along the northern #street# frontage of West 35th through West 39th Streets within 100 feet of Eleventh Avenue, as shown on Map 2 (Mandatory Ground Floor Retail) in Appendix A of this Chapter. However, any #zoning lot# fronting on such #streets# and partially within 100 feet of Eleventh Avenue may, as an alternative, apply the provisions of this Section to the entire West 35th, West 36th, West 37th, West 38th or West 39th Street frontage of the #zoning lot#.

(a) Retail continuity along designated streets in Subdistricts A, B, C, D and E

Map 2 in Appendix A of this Chapter specifies locations where the special ground floor #use# and transparency requirements of this Section apply. Such regulations shall apply along either 100 percent or 50 percent of the #building's street# frontage, as indicated on Map 2.

#Uses# within #stories# that have a floor level within five feet of #curb level# shall be limited to #commercial uses# permitted by the underlying district, not including #uses# listed in Use Groups 6B, 6E, 7C, 7D, 8C, 8D, 9B, 10B, 11 or 12D. Such #uses# shall comply with the minimum depth provisions of Section 37-32 (Ground Floor Depth Requirements for Certain Uses).

A #building's street# frontage shall be allocated exclusively to such #uses#, except for lobby space, entryways, entrances to subway stations, other subway-related #uses# as described in Section 93-65 (Transit Facilities), or within the Eastern Rail Yard Subarea A1 where such retail continuity requirements are applicable to #building# walls facing certain public access areas, pursuant to Section 93-71, as follows:

- (1) for #building# walls facing the outdoor plaza described in Section 93-71, paragraph (b): the through block connection described in Section 93-71, paragraph (d), and the connection to the public plaza described in Section 93-71, paragraph (e);
- (2) for #building# walls facing the through block connection described in Section 93-71, paragraph (d): the outdoor plaza described in Section 93-71, paragraph (b);
- (3) for #building# walls facing the connection to the #public plaza# described in Section 93-71, paragraph (e): the outdoor plaza described in Section 93-71, paragraph (b) and the public plaza described in Section 93-71, paragraph (c); or
- (4) a combination of retail #uses# and public access areas so as to satisfy such depth requirement for retail continuity.

The length of #street# frontage (exclusive of any portion of such #street# frontage allocated to entrances to subway stations and other subway-related #uses#) occupied by lobby space or entryways shall comply with the applicable provisions for Type 2 lobbies in Section 37-33 (Maximum Width of Certain Uses), except that within the Eastern Rail Yard Subarea A1, where the width of a lobby located on a #building# wall facing the eastern boundary of the outdoor plaza may occupy 120 feet or 25 percent of such #building# wall, whichever is less-, and within the Four Corners Subarea A2 of the Large-Scale Plan Subdistrict A, for a #development# occupying a full #block# with frontage on Hudson Boulevard East and Tenth Avenue and having two million square feet or more of #floor area#, the width of a lobby located on the Hudson Boulevard East #street# frontage or the Tenth Avenue #street# frontage may occupy up to 70 feet of the #building# wall width of the #building# located on such frontage.

* * *

93-60 MANDATORY IMPROVEMENTS

* * *

93-62 Street Tree Planting

In addition to the applicable underlying #street# tree planting requirements, in the Four Corners Subarea A2 of the Large-Scale Subdistrict A, trees shall also be planted along the #street# edge of the mandatory sidewalk widenings along West 34th Street. All such trees shall be provided for the entire length of the #street# frontage of the #zoning lot#, at maximum intervals of 25 feet. Trees shall be planted in gratings flush to grade in at least 200 cubic feet of soil per tree with a depth of soil at least three feet, six inches. Species shall be selected and installed in accordance with specifications established by the Department of Parks and Recreation. The provisions of this Section shall not apply where the Department of Parks and Recreation determines that such tree planting would be infeasible.

* * *

(On February 27, 2019, Cal. No. 8, the Commission scheduled March 13, 2019 for a public hearing. On March 13, 2019, Cal. No. 39, the hearing was closed.)

For consideration.

CITYWIDE

No. 11

VOIDS TEXT AMENDMENT

CITYWIDE N 190230 ZRY

IN THE MATTER OF an application submitted by the Department of City Planning pursuant to Section 201 of the New York City Charter for an amendment of Article II, Chapter 3 and related provisions of the Zoning Resolution of the City of New York, modifying residential tower regulations to require certain mechanical spaces to be calculated as residential floor area.

The proposed text amendment may be seen in the Comprehensive City Planning Calendar of March 13, 2019 (Cal. No. 40) and at the Department of City Planning web site: (www.nyc.gov/planning).

(On February 27, 2019, Cal. No. 1, the Commission scheduled March 13, 2019 for a public hearing. On March 13, 2019, Cal. No. 40, the hearing was closed.)

For consideration.

BOROUGH OF QUEENS

Nos. 12 & 13

47-15 34TH AVENUE REZONING

No. 12

CD 1 C 180530 ZMQ

IN THE MATTER OF an application submitted by Ashley Young LLC and John Young Associates LLC pursuant to Sections 197-c and 201 of the New York City Charter for an amendment of the Zoning Map, Section No. 9b:

- 1. changing from an R5 District to an R6B District property bounded by a line 150 northeasterly of 34th Avenue, 47th Street, a line 140 feet northeasterly of 34th Avenue, and a line midway between 46th Street and 47th Street;
- 2. changing from a C8-1 District to an R6B District property bounded by a line 140 feet northeasterly of 34th Avenue, 47th Street, 34th Avenue, a line 50 feet northwesterly of 47th Street, a line 100 feet northeasterly of 34th Avenue, and a line midway between 46th Street and 47th Street;
- 3. changing from an R5 District to an R7X District property bounded by a line 150 feet northeasterly of 34th Avenue, 48th Street, a line 140 feet northeasterly of 34th Avenue, and 47th Street:
- 4. changing from a C8-1 District to an R7X District property bounded by a line 140 feet northeasterly of 34th Avenue, 48th Street, 34th Avenue, and 47th Street;

- 5. establishing within existing and proposed R6B Districts a C2-4 district bounded by a line 150 feet northeasterly of 34th Avenue, 47th Street, 34th Avenue, and a line midway between 46th Street and 47th Street; and,
- 6. establishing within a proposed R7X District a C2-4 District bounded by a line 150 feet northeasterly of 34th Avenue, 48th Street, 34th Avenue, and 47th Street;

as shown on a diagram (for illustrative purposes only) dated November 13, 2018, and subject to the conditions of CEQR Declaration E-509.

(On February 13, 2019, Cal. No. 9, the Commission scheduled February 27, 2019 for a public hearing. On February 27, 2019, Cal. 32, the hearing was closed.

For consideration.

No. 13

CD 1 N 180529 ZRQ

IN THE MATTER OF an application submitted by Ashley Young LLC and John Young Associates LLC pursuant to Section 201 of the New York City Charter, for an amendment of the Zoning Resolution of the City of New York, modifying Appendix F for the purpose of establishing a Mandatory Inclusionary Housing area.

Matter underlined is new, to be added;

Matter struck out is to be deleted;

Matter within # # is defined in Section 12-10;

* * * indicates where unchanged text appears in the Zoning Resolution.

* * *

APPENDIX F

Inclusionary Housing Designated Areas and Mandatory Inclusionary Housing Areas

* * *

QUEENS

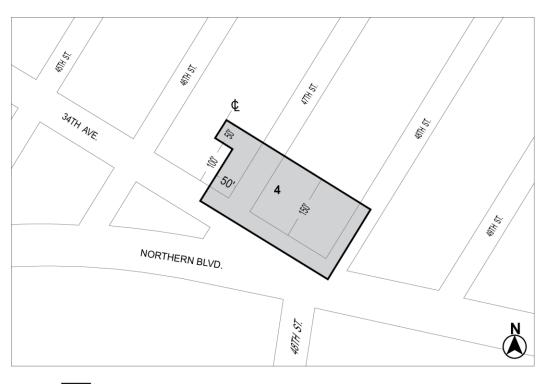
* * :

Queens Community District 1

* * *

Map 5 - [date of adoption]

[PROPOSED MAP]



Mandatory Inclusionary Housing Area (see Section 23-154(d)(3))

Area 4 — [date of adoption] — MIH Program Option 2

Portion of Community District 1, Queens

(On February 13, 2019, Cal. No. 10, the Commission scheduled February 27, 2019 for a public hearing On February 27, 2019, Cal. 33, the hearing was closed.

BOROUGH OF STATEN ISLAND

No. 14

NYPD MEDICAL

CD 2 C 190148 PCR

IN THE MATTER OF an application submitted by the New York City Police Department and the Department of Citywide Administrative Services, pursuant to Section 197-c of the New York City Charter, for the site selection and acquisition of property located at 1 Teleport Drive (Block 2165, Lot 120) for use as medical facility.

(On February 27, 2019, Cal. No. 9, the Commission scheduled March 13, 2019 for a public hearing. On March 13, 2019, Cal. No. 30, the hearing was closed.)

III. PUBLIC HEARING

BOROUGH OF QUEENS

No. 15

COURT SQUARE BLOCK 3

CD 2 N 190036 ZRQ

PUBLIC HEARING:

IN THE MATTER OF an application submitted by Court Square 45th Ave LLC, pursuant to Section 201 of the New York City Charter, for an amendment of the Zoning Resolution of the City of New York, modifying Article XI, Chapter 7 (Special Long Island City Mixed Use District).

Matter <u>underlined</u> is new, to be added;

Matter struck out is to be deleted;

Matter within # # is defined in Section 12-10;

* * * indicates where unchanged text appears in the Zoning Resolution.

ARTICLE XI SPECIAL PURPOSE DISTRICTS

Chapter 7

Special Long Island City Mixed Use District

* * *

117-40

COURT SQUARE SUBDISTRICT

* * *

117-421

Special bulk regulations

* * *

(a) The height and setback regulations of the underlying C5-3 District shall apply, except that:

- (1) no #building or other structure# shall exceed a height of 85 feet above the #base plane# within the area bounded by 23rd Street, 44th Road, a line 60 feet east of and parallel to 23rd Street, and a line 75 feet north of and parallel to 45th Road 45th Avenue; and
- on Blocks 1 and 3, the #street wall# of a #building or other structure# shall be located on the #street line# or sidewalk widening line, where applicable, and extend along the entire #street# frontage of the #zoning lot# up to at least a height of 60 feet and a maximum height of 85 feet before setback, except any portion of a #building# on Block 3 fronting upon 23rd Street may rise to a maximum height of 125 feet before setback. Recesses, not to exceed three feet in depth from the #street line#, shall be permitted on the ground floor where required to provide access to the #building#.

Above the level of the second #story#, up to 30 percent of the #aggregate width of street walls# may be located beyond the #street line#, provided no such recesses are within 15 feet of an adjacent #building#.

Above a height of 85 feet the highest applicable maximum #street wall# height, the underlying height and setback regulations shall apply. However, the underlying tower regulations shall be modified:

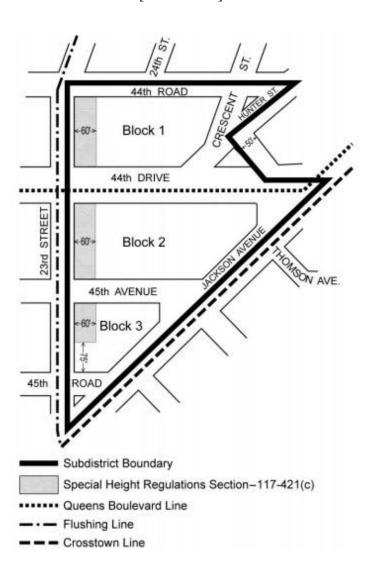
- (i) to permit portions of #buildings# that exceed a height of 85 feet to be set back at least five feet from a #wide street line#, provided no portion of such #building# that exceeds a height of 85 feet is located within 15 feet of a #side lot line#-, and
- (ii) so that the provisions of Section 33-451 (In certain specified Commercial Districts) regulating the aggregate area of a tower within 50 feet of a #narrow street# shall not apply to any #building# or portion of such #building# on Block 3 fronting upon 45th Avenue.

The provisions of this paragraph (c)(2) shall not apply to #enlargements# on #zoning lots# existing on June 30, 2009, where such #zoning lot# includes an existing #building# to remain with at least 300,000 square feet of #floor area#.

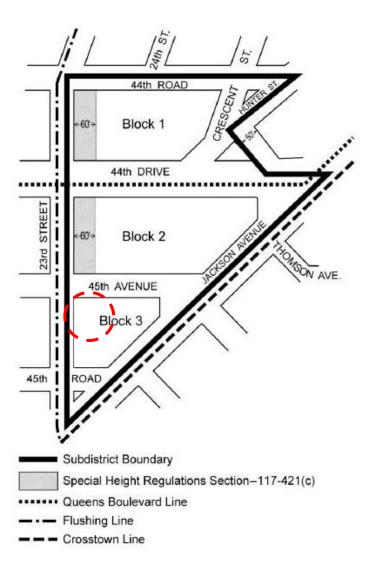
* * *

Court Square Subdistrict Plan Map and Description of Improvements

[EXISTING]



[PROPOSED]



* * *

(On March 27, 2019, Cal.No. 1, the Commission scheduled April 10, 2019 for a public hearing which has been duly advertised.)

Close the hearing.

IV. CITY PLANNING COMMISSION 2019 SCHEDULE OF MEETINGS

	SUN	MON	TUE	WED	THU	FRI	SAT		SUN	MON	TUE	WED	THU	FRI	SAT
\$			New Year's Day	2	3	4	5			1	2	3	4 Independence Day	5	6
JANUARY	6	7 REVIEW SESSION	8	CPC 9 PUBLIC MEETING	10	11	12		7	REVIEW SESSION	9	CPC 10 PUBLIC MEETING	11	12	13
	13	14	15	16	17	18	19	▎▐ጟ	14		16	17	18	19	20
	20	Martin Luther King, jr. Day	22	23	24	25	26	l I≓	21	22	23	24	25	26	27
	27	28 REVIEW SESSION	29	CPC 30 PUBLIC MEETING	31				28	29 REVIEW SESSION	30	CPC 31 PUBLIC MEETING			
RY		SESSION		MEETING		1	2			SESSION		MEETING	1	2	3
	3	4	Chinese New Year	6	7	8	9	AUGUST	4	5	6	7	8	9	10
:UA	10	11 REVIEW SESSION	12 Lincoln's Birthday	CPC 13 PUBLIC MEETING	14	15	16		11	REVIEW12 SESSION Eid al-Adha	13	CPC 14 PUBLIC MEETING	15	16	17
FEBRI	17	18 Presidents'	19	20	21	22 Washington's Birthday	23	ŏ	18			21	22	23	24
F	24	25 REVIEW SESSION	26	CPC 27 PUBLIC MEETING	28	Birtnday			25	26 REVIEW SESSION	27	CPC 28 PUBLIC MEETING	29	30	31
Г		SESSION		MEETING		1	2		1	Labor Day	3	4	5	6	7
CH	3	4	5	Ash Wednesday	7	8	9	BER	8	9 REVIEW SESSION	10	CPC 11 PUBLIC MEETING	12	13	14
RC	10	11 REVIEW SESSION	12	CPC 13 PUBLIC MEETING	14	15	16	EN I	15	16	17	18	19	20	21
MAR	17 St.Patrick's	18	19	20	21	22	23	EPTEMB	22	23 REVIEW	24	CPC 25 PUBLIC MEETING	26	27	28
	Day 24	25 REVIEW SESSION	26	CPC 27 PUBLIC MEETING	28	29	30	S	29	SESSION 30 Rosh Hashanah		MEETING			
Г	<u>, , , , , , , , , , , , , , , , , , , </u>	1	2	3	4	5	6				1	2	3	4	5
l,	7	8 REVIEW SESSION	9	CPC 10 PUBLIC MEETING	11	12	13	H H	6	7	8 Yom Kippur	9	10	11	12
PRII	14 Palm Sunday	15	16	17	18	19 Good Friday	20 Passover	OBER	13	14 Columbus Day	15 REVIEW SESSION	CPC 16 PUBLIC MEETING	17	18	19
ΑF	21 Easter	22 REVIEW SESSION	23	CPC 24 PUBLIC MEETING	25	26	27	OCT	20	21	22	23	24	25	26
	28	29	30	MEETING				$ \ ^{\circ}$	27 Diwali	28 REVIEW SESSION	29	CPC 30 PUBLIC MEETING	31		
				1	2	3	4			SESSION		MEETING		1	2
ļ	5	REVIEW 6 SESSION Ramadan	7	CPC 8 PUBLIC MEETING	9	10	11	BER	3	4	5 Election Day	6	7	8	9
MAY	12	13	14	15	16	17	18	NOVEMBER	10	Veterans' Day	12 REVIEW SESSION	CPC 13 PUBLIC MEETING	14	15	16
<	19	20 REVIEW SESSION	21	CPC 22 PUBLIC MEETING	23	24	25		17	18	19	20	21	22	23
	26	27 Memorial Day Observed	28	29	30	31		~	24	25	26	27	28 Thanksgiving	29	30
JUNE	3	00001100					1		1	2 REVIEW SESSION	3	CPC 4 PUBLIC MEETING	5	6	7
	2	REVIEW SESSION	4	CPC 5 PUBLIC MEETING	6 Eid al-Fitr	7	8	BER	8		10	11	12	13	14
	9	10	11	12	13	14	15	CEMB	15	16 REVIEW SESSION	17	CPC 18 PUBLIC MEETING	19	20	21
	16	17 REVIEW SESSION	18	CPC 19 PUBLIC MEETING	20	21	22	lШ	22	23 Hanukkah	24	25 Christmas	26 Kwanzaa	27	28
	30 23	24	25	26	27	28	29		29	30	31				
_	$\overline{}$							_							

Review Sessions start at 1:00 PM **Public Meetings** start at 10:00 AM